Delta Decadal Initiative: A framework for actionable research towards delta sustainability

> Efi Foufoula-Georgiou University of Minnesota

On behalf of an international team of collaborators

Joint Assembly, IAHS, IAPSO, IASPEI Deltas Symposium Gothenburg, Sweden July 24, 2013



Joint Assembly IAHS - IAPSO - IASPEI Gothenburg Sweden 22-26 July 2013









International Union of Geodesy and Geophysics (IUGG)

The "DELTAS Team"

Deltas: Landforms, Ecosystems and Human Activities Proceedings of HP1, IAHS-IAPSO-IASPEI Assembly, Gothenburg, Sweden, July 2013 (IAHS Publ. 358, 2013).

A vision for a coordinated international effort on delta sustainability

EFI FOUFOULA-GEORGIOU

Department of Civil Engineering and National Center for Earth-surface Dynamics, University of Minnesota, USA efi@umn.edu

Contributing authors I. Overeem (Univ. of Colorado, USA); Y. Saito (Geological Survey of Japan, Japan); S. Dech and C. Kuenzer (University of Wuerzburg, Germany), S. Goodbred (Vanderbilt University, USA); I. Harrison (Intern. Union for the Conservation of Nature, USA); E. Anthony (Aix-Marseille University, France); E. Brondizio (Indiana University, USA); J. Hutton (United Nations Univ., UK); R. Nicholls, Z. Matthews, J. Dearing, A. Lazar, and A. Baschieri (Univ. of Southampton, UK); A. Newton (Norwegian Inst. for Air Research, Norway); R. Ramachandran (Anna Univ., India); F. Renaud and Z. Sebesvari (United Nations Univ., Germany); C. Vorosmarty and Z. Tessler (City College of New York, USA); S. Costa (University of Vale do Paraíba, Brazil), K. M. Ahmed (Univ. of Dhaka, Bangladesh); M.M. Rahman (Bangladesh Univ. of Engr. and Technology, Bangladesh); G. Lintern (Natural Resources Canada, Canada); P. Van Cappellen and H. Durr (University of Waterloo, Canada), S. Gao (Nanjing Univ. China), M. Marchand and T. Bucx (Deltares, Netherlands); V. L. Nguyen (Vietnam Academy of Science and Technology, Vietnam); M. Goichot (World Wide Fund for Nature – Greater Mekong, Vietnam), and C. Paola, D. Mohrig, and R. Twilley (National Center for Earth surface Dynamics, USA).

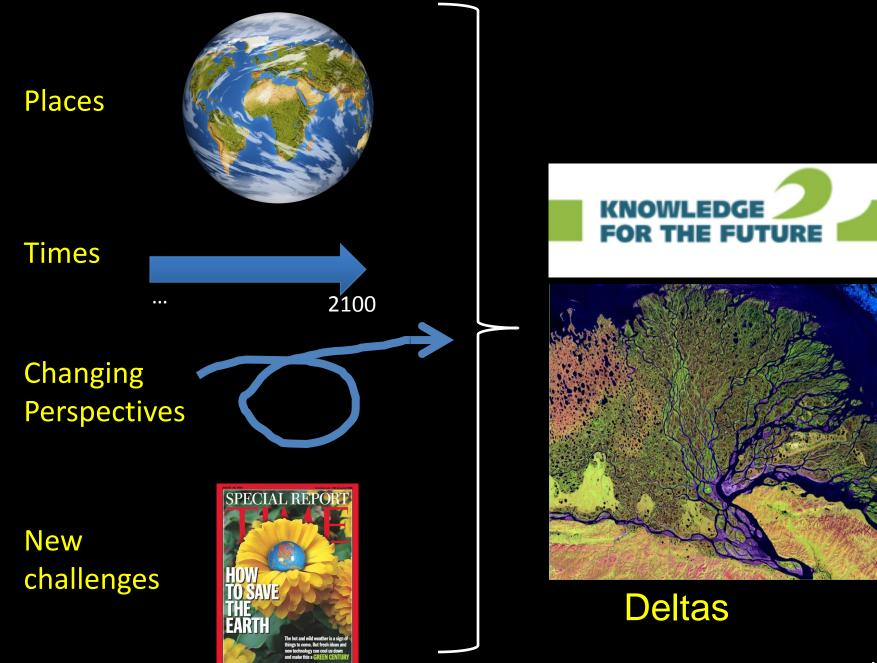
1

Why Deltas?

- 1. Deltas are home to over half a billion people (occupy only 1% of the world's land)
- 2. They are home to biodiverse and rich ecosystems, such as mangroves, reedlands and marshes
- 3. They are economic hotspots, food baskets for many nations, supporting much of the world's fisheries, forest products, and extensive agriculture
- 4. They are ports of entry supporting significant growing cities and harbors

YET ... they are disappearing at an alarming rate

- 1. Human actions from upstream deplete them from water and sediment : on a global scale >40% of river discharge and 26% of sediment are being intercepted by large reservoirs
- 2. Local exploration contributes to subsidence, loss of wetlands, and accelerated erosion
- 3. Sea level rise increases salinity and accelerates land loss
- 4. Tropical storms and cyclones cause devastating flooding





"There is on the globe one single spot..."

Thomas Jefferson to Robert R. Livingston, Washington,

April 18, 1802



"There is on the globe one single spot, the possessor of which is our natural and habitual enemy."

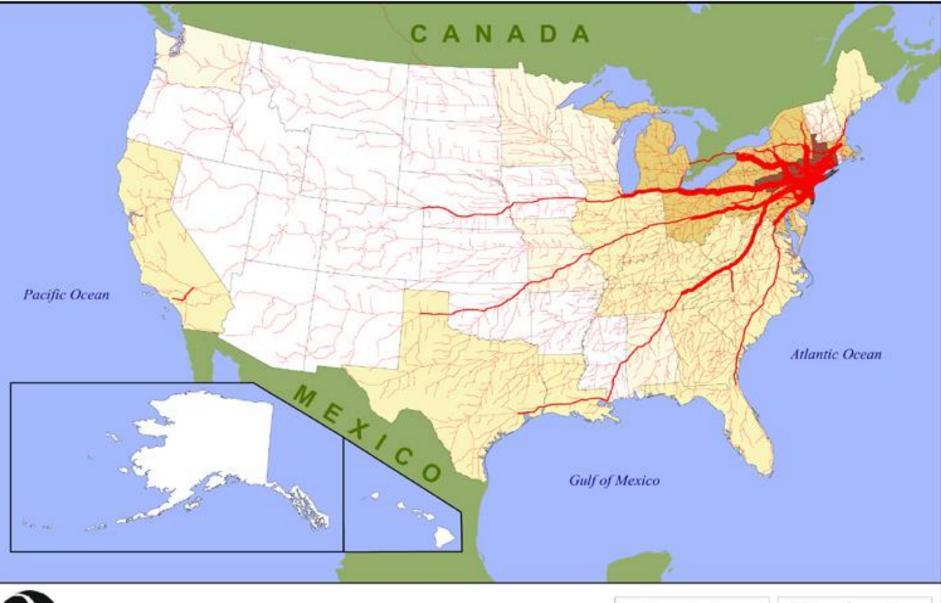
Thomas Jefferson to Robert R. Livingston, Washington, April 18, 1802

The Louisiana Purchase



"It is New Orleans, through which the produce of three-eighths of our territory must pass to market..."

Thomas Jefferson to Robert R. Livingston, Washington, April 18, 1802





U.S. Department of Transportation Federal Highway Administration Office of Freight Management and Operations Freight Analysis Framework Total Combined Truck Flows (1998)

NEW YORK






9

U.S. Department of Transportation Federal Highway Administration Office of Freight Management and Operations Freight Analysis Framework Total Combined Truck Flows (1998)

LOS ANGELES




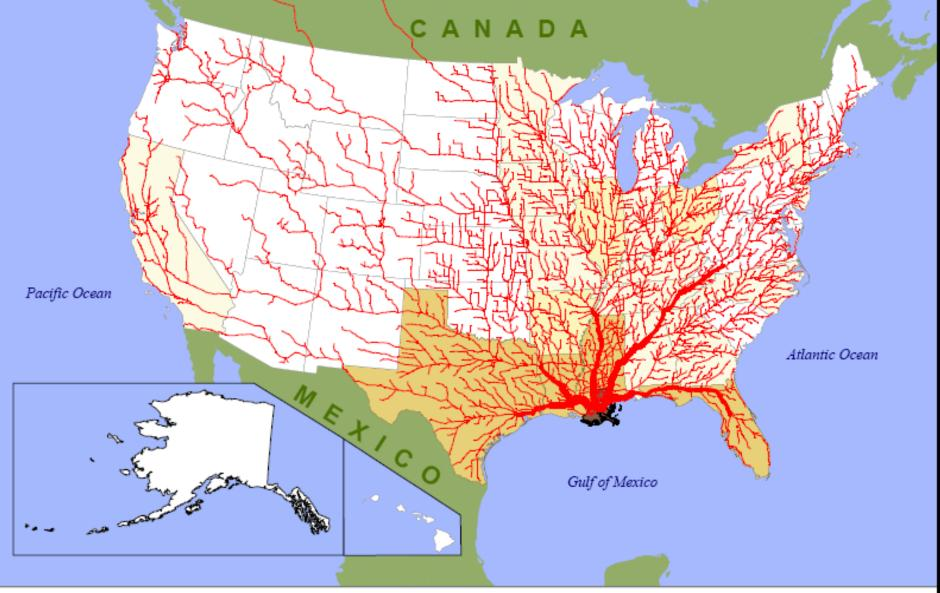




U.S. Department of Transportation Federal Highway Administration Office of Freight Management and Operations Freight Analysis Framework Total Combined Truck Flows (1998)

HOUSTON



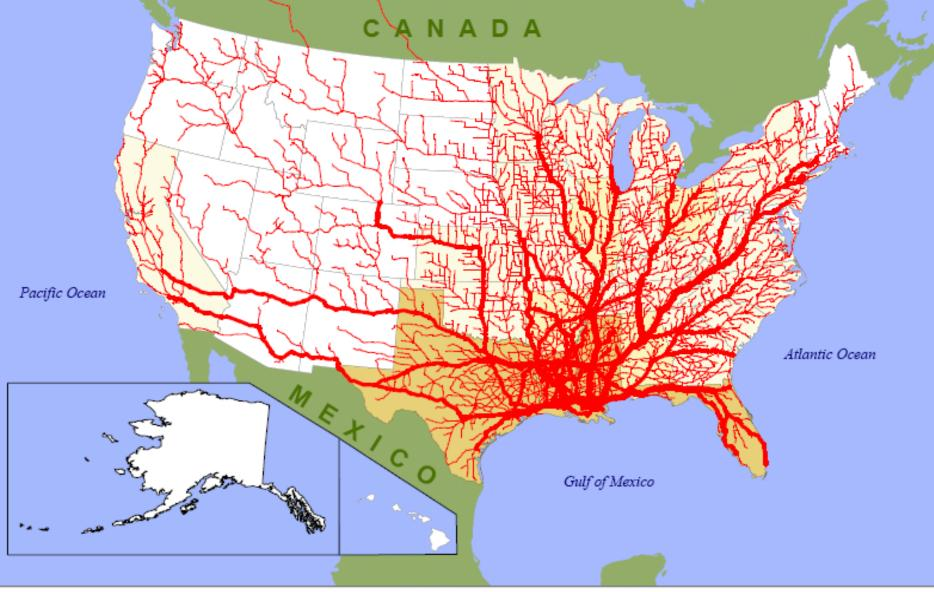




U.S. Department of Transportation Federal Highway Administration Office of Freight Management and Operations Freight Analysis Framework Total Combined Truck Flows (1998)

NEW ORLEANS

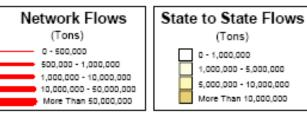
Network Flows	BEA to State Flows
(Tons)	(Tons)
0 - 2,000,000 2,000,000 - 5,000,000 5,000,000 - 10,000,000 10,000,000 - 25,000,000 More Than 25,000,000	0 - 1,000,000 1,000,000 - 3,000,000 3,000,000 - 9,000,000 More Than 9,000,000



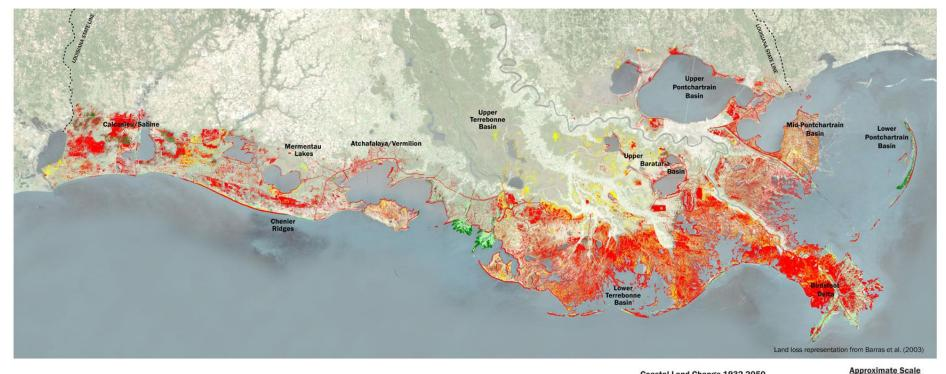
9

U.S. Department of Transportation Federal Highway Administration Office of Freight Management and Operations Freight Analysis Framework Total Combined Truck Flows (1998)

LOUISIANA



Coastal Louisiana is Facing a Crisis





Land loss: 1932-2000 (~6,000 Km²)

Potential Land loss: 2000-2050



Based on Coastal Louisiana has tost an average of 34 square miles of land, primarily markh, per year of the last 50 years. From 1932 to 2000 coastal Louisian has loat 1.900 square miles of land, roughly an area the size of the state of Delaware. If nothing is done to stop this land loss, Louisiana is expected to lose another 700 square miles of land, or about equal to the size of the great Washington D.C.Baltimore are, in the next 50 years. Further, Louisiana accounted for an estimated 90 percent of the coastal marsh loss in the lower 48 states during the 1990s.

Projected Future Land Change (2050)

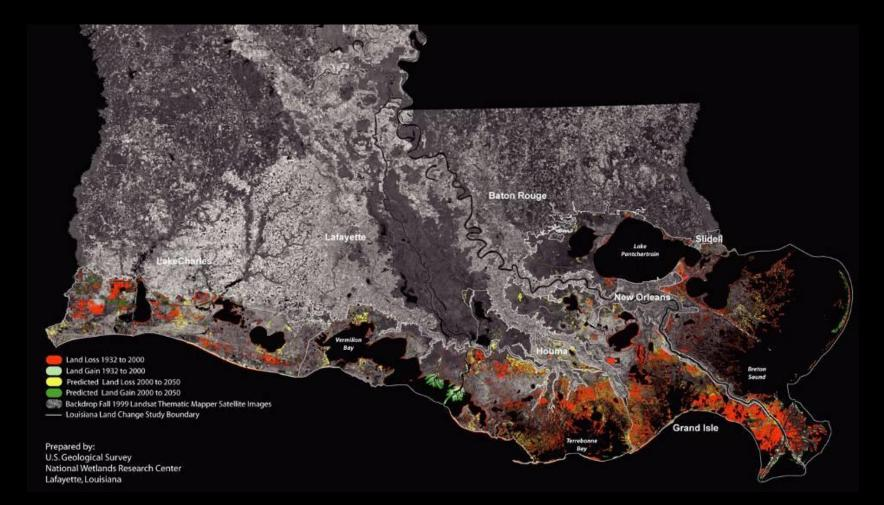
conceptual draft Not for distribution



10 miles

20 miles

The Mississippi River Delta is sinking



Delta Land loss: 1932 - 2000 (≈2,000 Km²)


2005 Hurricane Katrina Effects

Over 1400-Louisianans died Over 200,000 homes and businesses destroyed, damages or flooded

1,000,000 displaced attrans Economic Impact Executed \$100 billion

State/parish budget/economy devastated

New Orleans is threatened ...



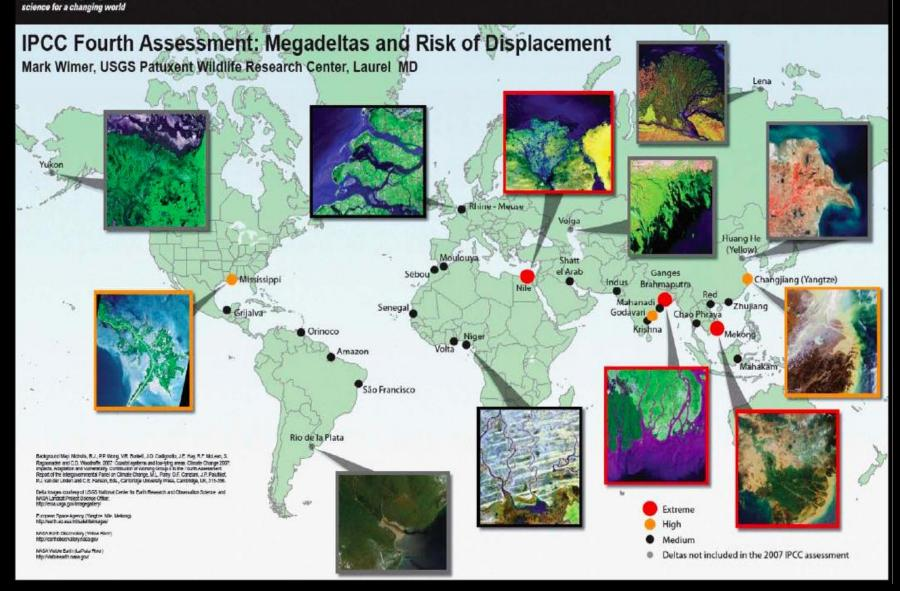
2009

2100

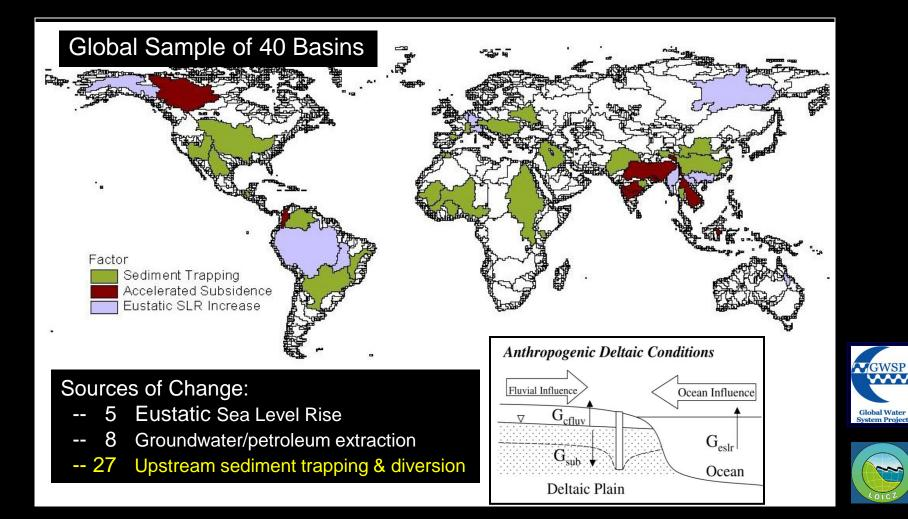
Blum, M.D. and H.H. Roberts (2009), Drowning of the Mississippi Delta due to insufficient sediment supply and global sea-level rise, National Geosciences, 2, 488-491

World deltas Under Threat

ISGS



Sediment Starved Deltas



Ericson et al., 2006, Global and Planetary Change

Slide courtecy of C. Vorosmarty

The Great Flood 1927 Displaced 700,000 Homes destroyed 130,000 Dead 246



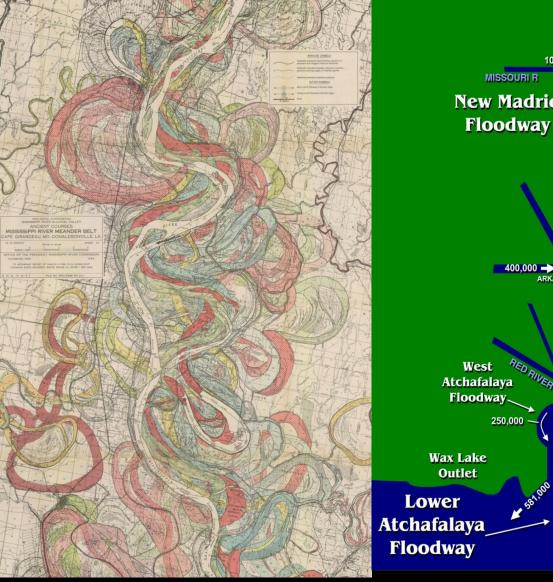


Library of Congress

John Stewart Curry *Hoover and the Flood* 1940

Transformation of the Alluvial-Delta Landscape

1928 Flood Control Act





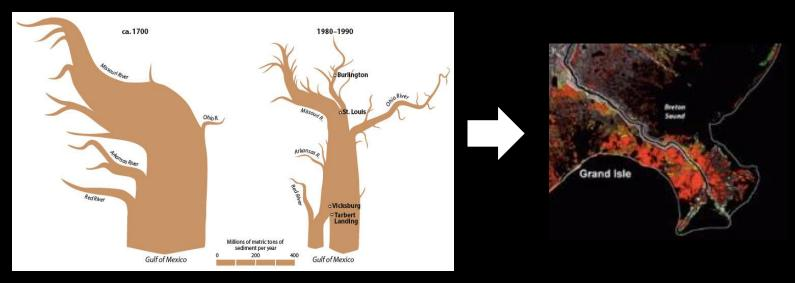
Slide courtesy of R. Twilley

Flood Protection Succeded...

>> 3,486 miles of levees were put in place...

"Since inception of the project in 1928, no project levee built to MR&T standards has ever failed." (USACE April 2009)

>> But river was cut-off from its floodplain and sediment supply to delta was reduced with known consequences ...



Sediment reduction

Delta land loss

'In making war with nature, there was risk of loss in winning,"

John McPhee, The Control of Nature

Data SIO, NOAA, U.S. Navy, NGA, GEBCO

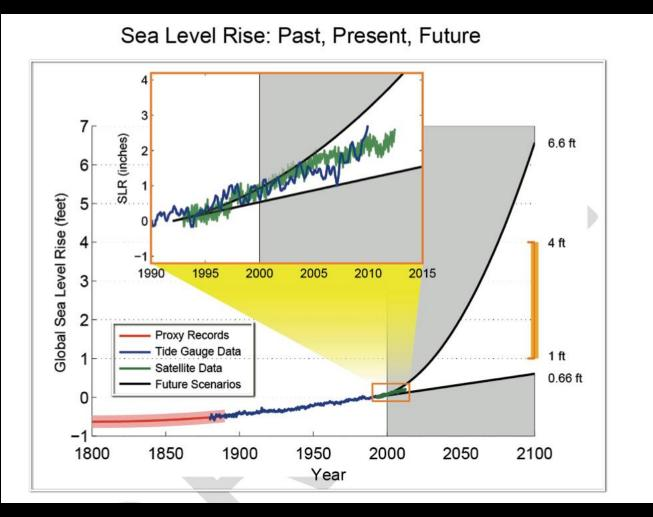
© 2012 Google © 2012 Cnes/Spot Image © 2012 Manabe com Googl

Basanti

HISTORY REPEATS ITSELF ... w/ even larger stressors Dam constructions Local Resource exploration Sea level Rise Intensified tropical storms

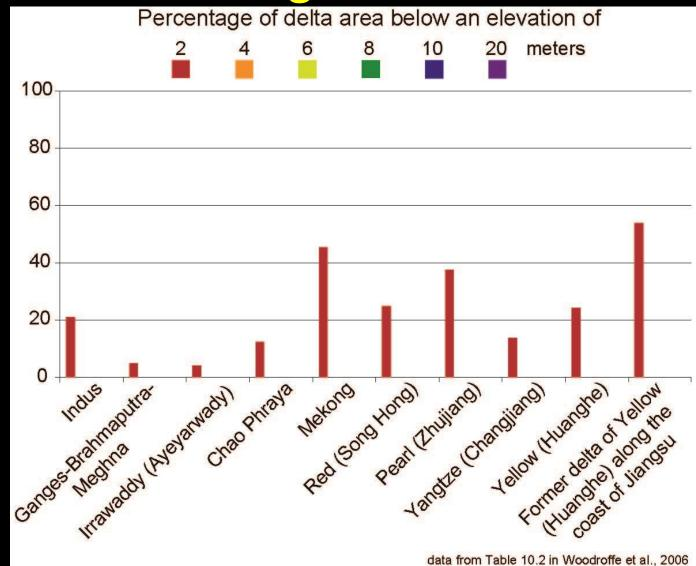
Food security Political instability Human health Extreme poverty Loss of biodiversity Groundwater contamination

Projected Sea Level Rise: 2010 - 2100

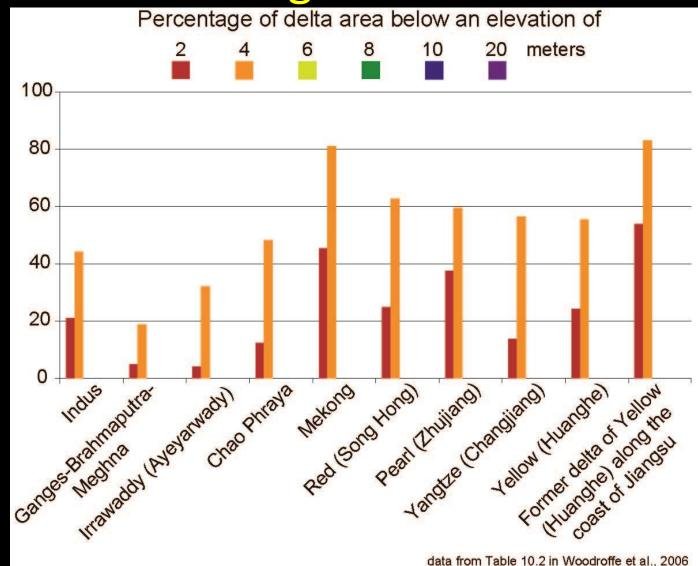


National Climate Assessment Report, 2013 Source: Josh Willis, NASA Jet Propulsion Laboratory

Vulnerability of Asian Megadeltas to Rising Sea Level



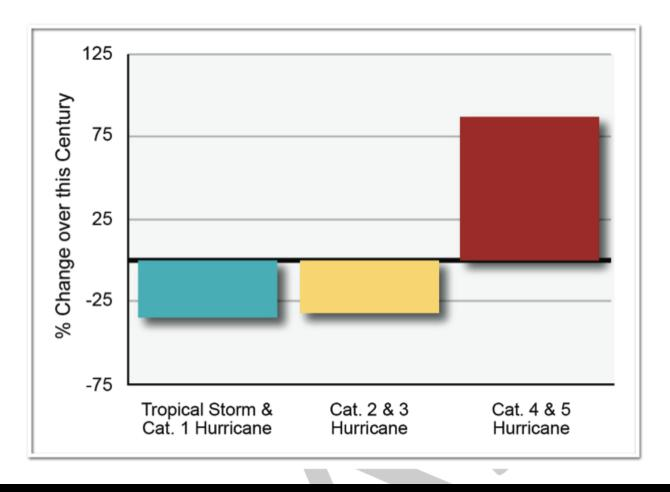
Vulnerability of Asian Megadeltas to Rising Sea Level



Projected Atlantic Hurricane Frequency

Period 2081-2100 compared with 2001-2020

Projected Changes in Atlantic Hurricane Frequency by Category



National Climate Assessment Report, 2013 28 Source: NOAA GFDL

Googl

Basanti

THE TIME IS NOW ... for a Global delta sustainability initiative

Data SIO, NOAA, U.S. Navy, NGA, GEBCO

© 2012 Google © 2012 Cnes/Spot Image © 2012 Manabe com







A coordinated campaign on deltas around the world for shared observations, research and strategies for adaptive management. An effort that is multidisciplinary in scope and international in participation.

Presentation can be found at: http://www.ce.umn.edu/~foufoula/presentations.php

World Delta Dialogue, New Orleans, Oct. 2010



INTERNATIONAL YEAR OF DELTAS 2013 : A PROPOSAL

We propose that 2013-2014 be designated the *International Year of Deltas* to: (1) increase awareness and attention to the value and vulnerability of deltas worldwide, (2) promote and enhance international and regional cooperation at the scientific, policy, and stakeholder level, and (3) focus and accelerate a comprehensive research agenda towards understanding and modeling these complex socio-ecological systems as the cornerstone of ensuring preparedness in protecting or restoring them in a rapidly changing environment.

FORUM

Foufoula-Georgiou et al., Oct., 2011

International Year of Deltas 2013: A Proposal

PAGES 340-341

Marine and lacustrine deltas around the world are economic and environmental hot spots. They occupy approximately 1% of the Earth's land area but are home to more than 500 million people—a population density more than 10 times the world average [Ericson et al., 2006]—all within 5 meters of

There is an urgent need to rally the international community for a focused effort toward a holistic physical-socioeconomic understanding of deltas as critically delicate and vulnerable systems undergoing change. Such understanding is a basic requirement for their management, protection, and restoration.

We propose that 2013–2014 be designated as the International Year of Deltas (IYD) to geomorphology, ecology, sediment engineering, hydrology, coastal oceanography, stratigraphy, geography, history, anthropology, sociology, political sciences, and economics.

Basic research questions across these disciplines include the following:

 What are the system dynamics of a delta, its main processes and reservoirs, feedback loops, system gains, and relevant parameters that govern dynamic equilibrium states? How strong is the two-way coupling between the ecological communities of the delta top and the geomorphic (physical) template?

2. How does the delta system (distributaries, wetlands, lakes, lagoons, and coastlines) self-organize into a dynamic structure capable of maintaining the subaerial delta over different time scales?

How do perturbations in the incoming

Vision for the IYD

- (1) Increase awareness and attention to the value and vulnerability of deltas worldwide
- (2) Promote and enhance international and regional cooperation at the scientific, policy, and stakeholder level
- (3) Launch a 10-year initiative committed to understanding these complex socio-ecological systems as the cornerstone of ensuring preparedness in protecting and restoring them in a rapidly changing environment

www.iyds-2013.org



Why Deltas? IYD Goals Join us Delta Events Sponsors Documents Delta Resources Show me Deltas!



Photo courtesy of USGS, EROS Data Center

Marine and lacustrine deltas around the world are economic and environmental hotspots. They occupy approximately 1% of the Earth's land area but are home to greater than 500 million people — all within 5 meters of present-day sea level. Deltas support high productivity, rich biodiversity, and

IYD Sponsors



International Union of Geodesy and Geophysics

International Association of Hydrological Sciences





Land-Ocean Interactions in the Coastal Zone










American Rivers Rivers Connect Us





International Geographical Union







International Geosphere-Biosphere Programme International Association of the Physical Sciences of the Ocean

DELTAS Sustainability Initiative

A successful proposal to the Belmont Forum



G8MUREFU3FP-2201-037: Catalyzing action towards sustainability of deltaic systems with an integrated modelling framework for risk assessment

DELTAS Sustainability Initiative



USA: E. Foufoula-Georgiou (Univ. of MN); I. Overeem (Univ. of Colorado); S. Goodbred (Vanderbilt University); I. Harrison (Int. Union for Conservation of Nature); C. Vorosmarty and Z. Tessler (City College of New York); E. Brondizio (Indiana University)
Japan: Y. Saito (Geological Survey of Japan, Japan);
Germany: S. Dech and C. Kuenzer (University of Wuerzburg); F. Renaud (United Nations Univ.);
France: E. Anthony (Aix-Marseille University);
U.K: J. Hutton (United Nations Univ.); R. Nicholls, Z. Matthews, J. Dearing, A. Lazar, and A. Baschieri (Univ. of Southampton);
India: R. Ramachandran (Anna Univ.)

Netherlands: M. Marchand and T. Bucx (Deltares)

Bangladesh: K.M. Ahmed (Univ. of Dhaka); M.M. Rahman (Bangladesh Univ. of Engineering and Technology);

Vietnam: V. L. Ngugen (Vietnam Academy of Science and Technology); M. Goichot (World Wide Fund for Nature – Greater Mekong)

Norway: A. Newton (Norwegian Inst. for Air Research, Norway);

Brazil: S. Costa (University of Vale do Paraíba),

Canada: G. Lintern (Natural Resources Canada); P. Van Cappellen and H. Durr (University of Waterloo),

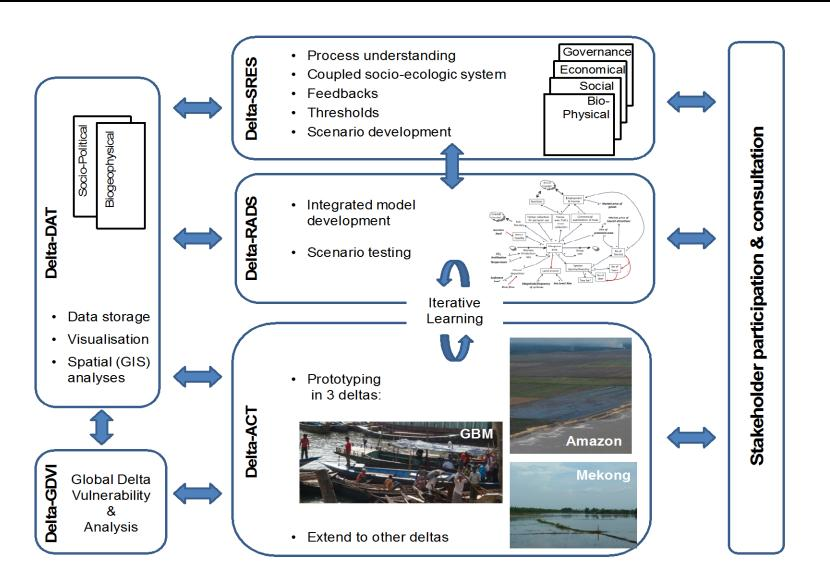
China: S. Gao (Nanjing Univ.),

DELTAS Sustainability Initiative



- Advance science on resilience and sustainability of deltas as critical coupled socio-ecological systems undergoing change (Delta-SRES)
- 2. Develop and deliver a science-based delta sustainability framework for risk assessment and decision support (Delta-RADS)
- 3. Build an international repository of data sets including physical, social, and economic data (Delta-DAT)
- 4. Implement and demonstrate the developed modeling and decision support framework in selected deltas in partnership with local stakeholders, and open to door for global use and adoption (Delta-ACT)

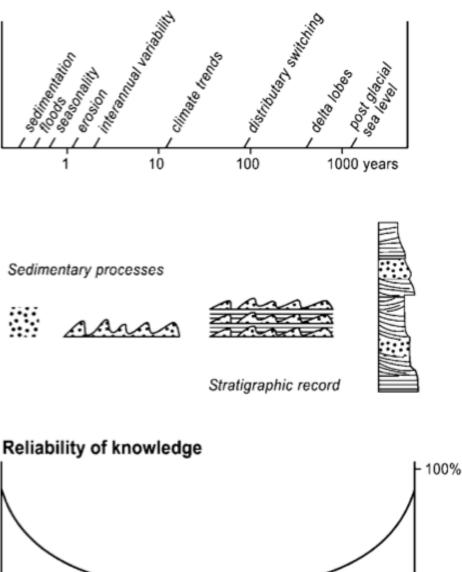
DELTAS Sustainability Initiative



Major science questions

- (1) How do climate change, pressure on resources, and engineering/ infrastructure development make people, biodiversity, and delta ecosystems vulnerable?
- (2) How is this vulnerability to be measured?
- (3) How do delta areas absorb extreme events? What are the hydrological and ecological thresholds underlying the integrity of a delta region?
- (4) What are the relevant local and regional hydrological, biophysical and social stressors for a particular delta system, how do these interact, and how do they vary spatially and over time?
- (5) How can regional delta sustainability be balanced with economic growth? and
- (6) How can one reduce future risk while attaining sustainable development?

Natural Processes



10

100

1000 years

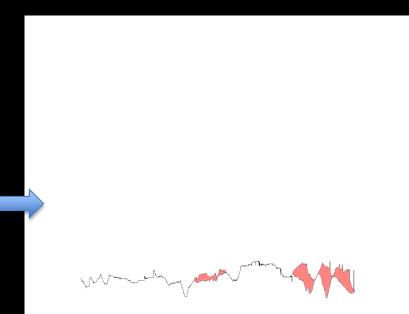
Gaps in Knowledge

Large range of scales Large range of processes

Woodroffe, et al., Ch 10, Harvey et al. (eds), 2006

Controlled Laboratory experiments: Form Deltaic Surface Evolution to Stratigraphy

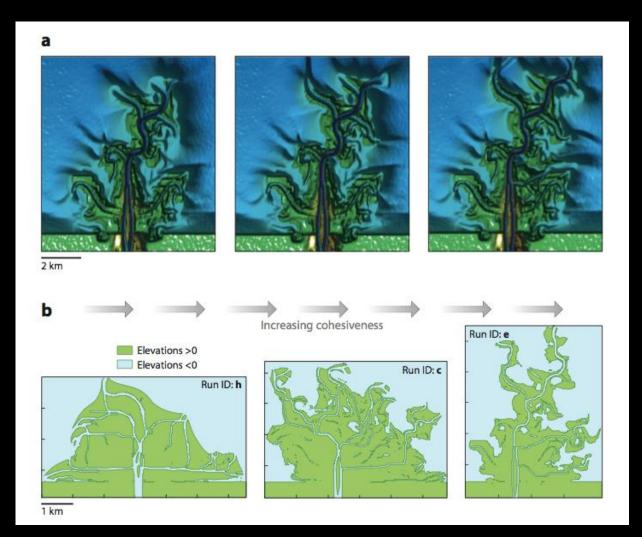




Experiment DB03, SAFL – see Sheets et al., 2007 Ganti et al., JGR-ES, 2011, 2013



Numerical Modeling: Effect of cohesiveness on delta form



Edmonds & Slingerland (2010) ⁴²

Learning from Nature

All since 1980 >100 km2


Wax lake and Atchafalaya deltas can serve as Natural Laboratories NSF-funded project DDC

Mostly since 1973

Slide courtesy of D. Mohrig

Learning from Nature

"Edge effects": habitat boundaries are disproportionally productive and effective in sediment trapping

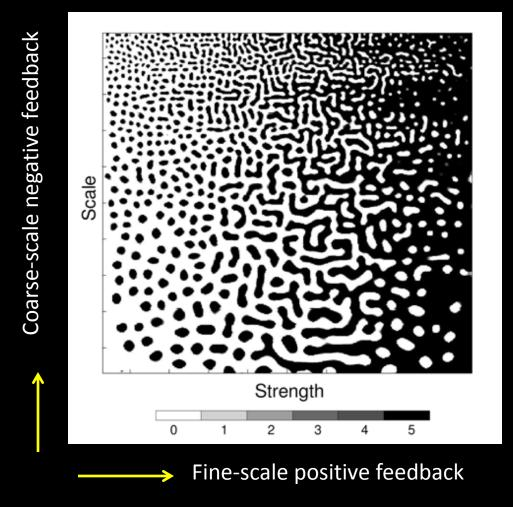


Response to Catastrophic events and thresholds to recovery

Hurricane Katrina, 2005



Interplay of fine and coarse scale feedbacks for vegetation patterns —> resilience



Vegetation patterns are the result of fine-scale positive feedback and coarse-scale negative feedback. .

Lena Delta Siberia

10 mi

Warnings to critical slow down?

Als.

Human modification of deltas e.g., Yellow River Delta – Aquaculture Expansion 1995-2010



1995



2010







The Ganges-Brahmaputra-Meghna (GBM) Delta:

FACTS:

-- ~100,000 km² draining land from Bangladesh, Bhutan, China, India and Nepal.

-- 147 million people (in 2000) in extreme poverty. Population expected to increase by 28% by 2015.

-- 30% of Bangladesh is within 5 m of sea level, tidal water movement 100 km inland during the dry season

-- Proposed construction of mega dams and major diversions in India and China threaten sediment starvation and reduced water availability in the dry season

-- Reduced river flows and intensive shrimp farming cause severe saltwater intrusion in the coastal fringe degrading the ecosystem

The Mekong River Delta (MRD):

FACTS:

-- 94,000 km² and population of 17 million, one of Asia's main food baskets, and second only to the Amazon in terms of fish biodiversity.

-- Socio-economic transformation and urbanisation lead to degradation of forest and wetland areas and increased water pollution.

-- Large-scale sand mining, mangrove removal for shrimp farms, dikes and embankments to protect shrimp farms from flooding increase vulnerability

-- Hydropower needs expected to rise 7% a year over the next 20 years; exhausting the river's hydropower-generating capacity will lead to a 7 x increase in reservoir sediment trapping efficiency with adverse effects on fisheries and coastal erosion.

-- The Mekong river catchment is shared among six countries (China, Myanmar, Lao PDR, Thailand, Cambodia and Vietnam) – potential source of conflict in harnessing the resources of the basin, especially hydropower development.

The Amazon River Delta (ARD):

FACTS:

The world's largest, contributing 20% (175,000 m³/s) of the total global river discharge to the oceans and discharging the highest total sediment load.
 Influences the coastal economies of Brazil, French Guiana, Surinam, Guyana and Venezuela.

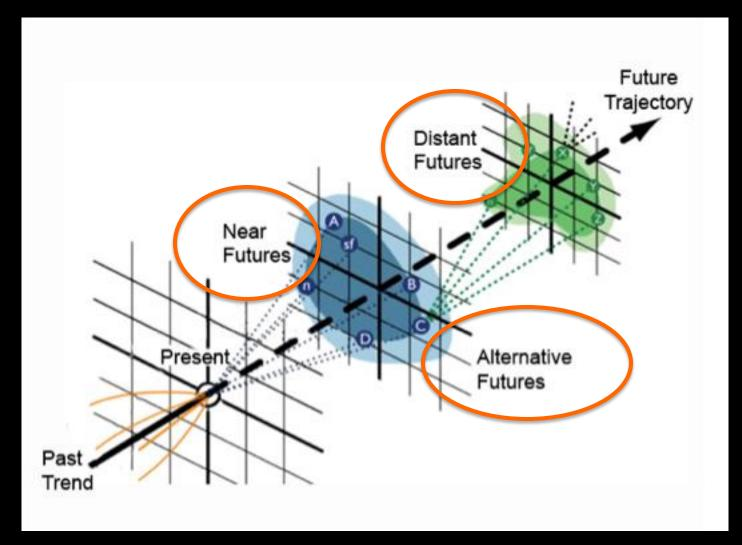
-- Often classified as 'low risk' because of its limited damming and water/oil extraction.

-- The conversion of mangrove forests to shrimp farms are an emerging environmental challenge.

-- Deforestation proceeds rapidly, and population, economy, and infrastructure are growing quickly.

-- The projected construction of dams, ports and aqueducts will impact water and sediment flow from large tributaries

We are at the junction of defining alternative futures



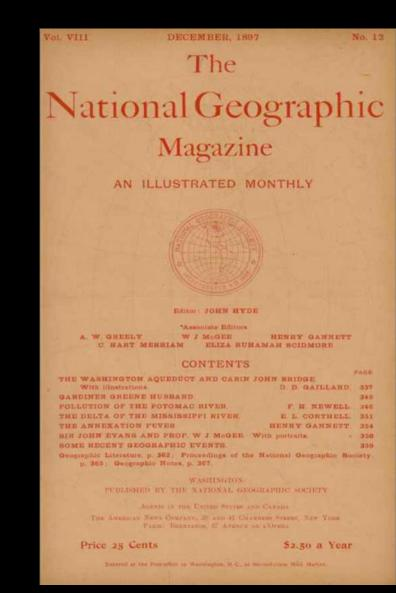
Morley et al, Past, Present, and Future Landscapes

Distant futures are not that distant ...

"even given subsidence and reduction of sediment delivery...the great benefit to the present and two or three following generations...far outweighs the disadvantages to future generations...

National Geographic, 1897

Slide modified from Robert Twilley



Laws of nature are "harder" than concrete ...

"Every phenomenon and apparent eccentricity of the river ... is controlled by law as immutable as the Creator, and the engineer need only to be insured that he does not ignore the existence of any of these laws, to feel positively certain of the results that he aims at. "

"If the profession of an engineer were not based upon exact science, I might tremble for the result, in view of the immensity of the interest dependent on my success."

From James B. Eads, USACE, circa 1876 taken from 'The Control of Nature' by John McPhee, 1989

Slide modified from Robert Twilley

Closing Thoughts

- We cannot ignore anymore the downstream effects of upstream river basin management and exploration (need a "multi-generational" perspective)
- 2. Nature is making some statements and will continue to make them so it is better to work with her than against her
- 3. It is not about hydrologic and hydraulic engineering anymore: it needs an understanding of "water-land-sediment-biota-ocean interactions" and an approach that acknowledges deltas as dynamic socio-ecological systems
- 4. Deltas are rich platforms for basic research but there is urgency to make this research actionable and start using our knowledge now having in mind an adoptive management approach
- 5. International coordinating efforts and local engagement are critical elements for progress and success

To leave in harmony in the Anthropocene demands that we must beat the "Tragedy of the commons"



... without clearly defined property rights, common resources will be overexploited because individuals ignore the effects of their actions on the overall pool ...

Thank you



Copyright 2013

tagxedo.com